PASQUOTANK REGIONAL COUNCIL

Municipal Building 103 Main Street Columbia, North Carolina 252/796-2781

November 15, 2000

AGENDA

*** Optional Scuppernong Riverwalk Tour beginning at 3:00 pm ***
(meet in Municipal Building)

4:00	Welcome & Call to Order	Chairman Haste
4:05	Roll Call and Guest Introductions	Joan Giordano
4:10	Update on Demonstration Project: Slide presentation RE: Town of Winfall Constructed Wetlands Project	Rodney Johnson Albemarle RC&D
4:30	Virginia's Watershed Roundtables	Noah Hill VADCR/APNEP Liaison
4:50	National Wildlife Refuges in NC and VA: Comprehensive Conservation Planning	Bob Glennon USFWS
5:40	New Business and/or Public Comment	ALL
5:50	Plans for Next Meeting	ALL
6:00	Adjourn	

and the second of the second o

THE ALBEMARLE-PAMLICO NATIONAL ESTUARY PROGRAM

Public Involvement Office

MEMORANDUM

TO: Pasquotank River Basin Regional Council Members

FROM: Joan Giordand, Public Involvement Coordinator

SUBJ: Next Meeting - February 15, 2001

DATE: January 18, 2001

Hi, and Happy New Year to all of you! I hope your Holiday Season was restful and joyous.

In addition to wanting to wish you a Happy New Year, I also want to let you know about the plans for our next meeting. As indicated in the minutes attached, we'll be gathering at the **Municipal Building in Columbia beginning at 4:00pm**. We have met at this location before, but for those of you who may not have attended those meetings, the address is **103 Main Street**.

I hope you'll make every effort to attend, as we have old and new business needing attention. Among those items of business, please remember that the NC Division of Water Quality (DWQ) is preparing to enter the cycle for renewal of permits in the basin, and the Pasquotank River Basinwide Water Quality Management Plan is consequently being updated. You have met Kate Moore, a planner with DWQ's Basinwide and Estuary Planning Unit, and the staff person responsible for developing the updated Plan. We also need to turn our attention to the MOA between NC and the Commonwealth of Virginia relative to planning for an official "Signing Ceremony." Always of interest is the status of our demonstration projects And on and on!

I look forward to seeing each of you for the first meeting of the New Year, and the new millennium! As always, thank you for your dedication to protecting the natural resources of eastern North Carolina and all you undertake in doing that. Please drive safely!



Albemarle-Pamlico National Estuary Program

November 7, 2000

MEMORANDUM

TO:

Pasquotank Regional Council Members

FROM:

Guy Stefanski

APNEP Coordinator

SUBJECT:

Next meeting on November 15, 2000

Please find enclosed the agenda for our next meeting being held on November 15th in Columbia, North Carolina (same site as our last meeting) -- as well as minutes from our previous meeting on September 20th. Please meet in Municipal Building at 3:00 pm to begin an optional walking tour of the Scuppernong River. Our regular meeting will begin at 4:00 pm.

Rodney Johnson (Albemarle RC&D) will be on hand to show us some slides of our demonstration project involving the Town of Winfall. Noah Hill (VADCR/APNEP Liaison), whom you met during our last meeting, is back to give us a presentation on Virginia's Watershed Roundtables and Bob Glennon (Natural Resource Planner, USFWS) will talk about conservation planning efforts underway to better manage the National Wildlife Refuge system in the Pasquotank River Basin and surrounding areas. This would include the Back Bay-Currituck Sound-Mackey Island area, the Great Dismal Swamp, the Alligator River NWR, Lake Mattamuskeet and Pea Island.

Please make every effort to attend this meeting. If for some reason you cannot attend, please call me at 919/733-5083 ext. 585 or Joan Giordano at 252/946-6481 ext. 269 and let us know. I look forward to seeing you in Columbia.

Travel safely.

PASQUOTANK REGIONAL COUNCIL

Municipal Building 103 Main Street Columbia, North Carolina 252/796-2781

November 15, 2000

AGENDA

*** Optional Scuppernong Riverwalk Tour beginning at 3:00 pm ***
(meet in Municipal Building)

4:00	Welcome & Call to Order	Chairman Haste
4:05	Roll Call and Guest Introductions	Joan Giordano
4:10	Update on Demonstration Project: Slide presentation RE: Town of Winfall Constructed Wetlands Project	Rodney Johnson Albemarle RC&D
4:30	Virginia's Watershed Roundtables	Noah Hill VADCR/APNEP Liaison
4:50	National Wildlife Refuges in NC and VA: Comprehensive Conservation Planning	Bob Glennon USFWS
5:40	New Business and/or Public Comment	ALL
5:50	Plans for Next Meeting	ALL
6:00	Adjourn	

and the second of the second o

en en 1970 de la companya de la com La companya de la co La companya de la co

and the second of the second o

.

.

ALBEMARLE-PAMLICO NATIONAL ESTUARY PROGRAM

Pasquotank River Basin Regional Council

Columbia Municipal Building Columbia, NC November 15, 2000

MINUTES

Chairman Erie Haste called the meeting to order at 4:00pm. He expressed his appreciation to Carlisle Harrell for arranging the meeting place, and for the tour of the Scuppernong Riverwalk which preceded the business meeting. He asked Joan Giordano to call the roll; she did, and determined that a quorum was present for official conduct of business. (See Attachment A)

Through motion made by Carlisle Harrell, and second by Cheryl Byrd, the minutes from the previous meeting were approved as mailed, with two modifications: Yates Barber asked that under **OLD BUSINESS**, the information concerning the Currituck Sound Study funds be corrected to say that the funds were still available. And Chairman Haste asked that the word "resent" (contained in the same paragraph) be changed to "re-sent" because he felt it read as though he was resenting having to send letters to the NC Congressional delegation. Chairman Haste continued on to say he had received acknowledgement of the letters from Senators Helms and Edwards indicating they would do all they could to see the funds were allocated to the Study project.

Chairman Haste then offered congratulations to Cheryl Byrd for the respectable showing she received during the recent NC House of Representatives election. As a result of running for the State House, Cheryl no longer retains her seat as a Dare County commissioner. Because she was that group's appointed delegate to the Pasquotank River Basin Regional Council (PRBRC), question arose about her remaining on the PRBRC. Chairman Haste urged her to remain, and asked Joan Giordano to contact the Dare Co. offices to request her continued involvement on their behalf.

Due to the absence of some county officials, Chairman Haste requested that those members be contacted to determine their preference for remaining on the PRBRC. It was brought to Chairman Haste's attention that the members in question were in violation of the PRBRC by-laws which state that more than <u>2 UNEXCUSED</u> absences resulted in expulsion from the group. Despite this policy, he wanted them to be contacted and also wished that the <u>entire</u> PRBRC membership be consulted about meeting in the evening, as opposed to the late afternoon. He thought that perhaps the present meeting hour was inconvenient, and resulted in non-attendance.

Rodney Johnson, Albemarle RC&D Council Chairman, presented an update on the PRBRC demo project (Winfall constructed wetland system for filtering backwash from the town's water treatment plant), and indicated, through the use of slides and comment,

that the project is progressing well. Of special note, was the use of inmate labor for site preparation and cleaning up.

Noah Hill, Virginia Dept. of Conservation and Recreation, explained the formation of the Va. Watershed Roundtables that are (somewhat) patterned after the APNEP Regional Councils. Mr. Hill is the Watershed Field Coordinator for the Va. DCR and performs necessary liaison activities between the two states with respect to cooperation and coordination of CCMP implementation. He also commented on the status of the pending MOA between North Carolina and the Commonwealth of Virginia, saying it was nearing final approval in its travels through Richmond.

Bob Glennon, USF&W planner, gave a presentation pertaining to area Wildlife Refuges. Mr. Glennon is tasked with developing Comprehensive Conservation and Management Plans for the wildlife refuges in NC and Virginia. He noted that there are 11 refuges in the Tar-Pam, Roanoke, Neuse and Cape Fear ecosystems, each with a specific focus. For example, the Alligator River Refuge is focused on the reintroduction of the red wolf. Chairman Haste asked that he keep the PRBRC updated from time to time on progress of CCMP development.

Under the **NEW BUSINESS** portion of the agenda, Kate Moore, DWQ Planner and staff person responsible for developing the Chowan and Pasquotank Basinwide Water Quality Management Plans, distributed a handout updating water quality information in the Pasquotank river basin. (See Attachment B) Ms. Moore was asked by a RC member to please gather water quality information pertaining specifically for the New River, as he understood there was a spill there which may have compromised water quality.


Under the **PUBLIC COMMENT** portion of the agenda it was noted that FEMA was intending to update the flood maps for 6 NC river basins including the Cape Fear and the White Oak.

Cheryl Byrd asked that a summary of the Coordinating Council meeting originally scheduled for January 15th, be made at the next meeting. She further requested exercising caution when scheduling meetings because most Boards of County Commissions meet the 1st and 3rd Mondays of the month.

There being no further business, the meeting was adjourned. The next meeting date was set for February 15th in Columbia at the Municipal Building, beginning at 4:00pm.

DRBRC Attendance 11-15-00

Pan Siordano APPNE APNEP Stoff Division of Water Quality Surgeo Hereford Katé Moore Krie Haste & DARE-AT KREGE CALL PARES Coon Dhyson Dage Courty Commissione Alleende RCal) Carlifle Harrey Town of Colombia Tynell County Nelson Smith Pasquotonk Co. yates Borber flood M Hill UA BCR Mike Bryant USFWS Allgalor River NWR



Qualitative Water Quality Update-- Pasquotank River Basin

November 15, 2000
Kate Moore
Division of Water Quality
Basin and Estuary Planning Unit
919-733-5083

Mike Yount, Environmental Technician, gave Kate Moore a qualitative update on the water quality in the Pasquotank basin over the summer and fall. Kate requested the information so that she could relay it to the Pasquotank Regional Council at their next meeting. A detailed, quantified evaluation of water quality trends in the Basin was not available due to ESB staff resource limitations.

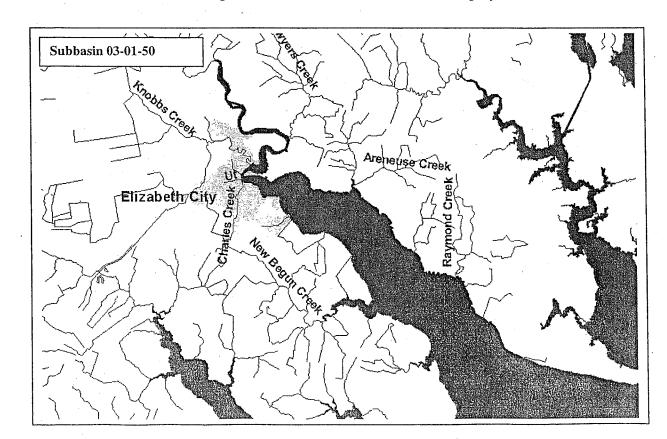
Albemarle Sound- Fair (rate it about a 6 or 7 on a scale from 1-10 with 10 being the best). No major problems. The water quality hasn't been as good as we'd like, but it hasn't been as bad as it could have been given Hurricane Floyd. (Potential Floyd impacts could have been increased nutrients, and low dissolve oxygen due to increased organic loading.) Luckily we had enough flushing so that there were little negative impacts. Recently, there has been increased salinity lately due to a lack of rain.

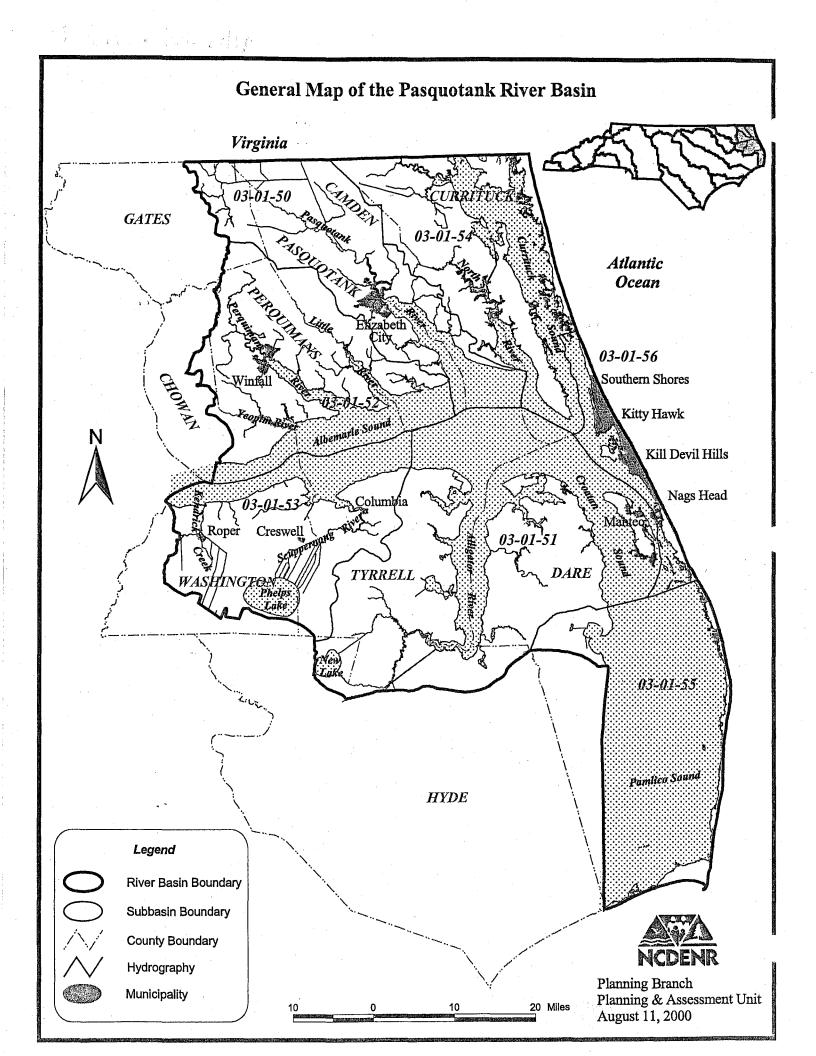
Pasquotank River- Several algal blooms have occurred. Possible factors influencing the blooms could have been the recent lack of wind or rain (which would have increased mixing.) There were several blooms in New Begun Creek and Areneuse Creek. Most of the blooms were confined to tributaries, but sometimes the blooms included substantial portions of the river proper. The algae were a blue-green type, with no reported secondary effects on fish or human health. As a comparison, there were no reported algal blooms last year. There has also been an increased salinity lately due to a lack of rain.

Pasquotank Tributaries- The Scuppernong, Little River, and Alligator could be rated a 6 or 7 on a scale from 1-10. There were no elevated fecal coliform reported.

Fish Kills- None reported this year.

Mike Yount recommended that management efforts be directed at runoff and drainage systems.





ALBEMARLE-PAMLICO NATIONAL ESTUARY PROGRAM

Pasquotank River Basin Regional Council

Columbia Municipal Building Columbia, NC November 15, 2000

MINUTES

Chairman Erie Haste called the meeting to order at 4:00pm. He expressed his appreciation to Carlisle Harrell for arranging the meeting place, and for the tour of the Scuppernong Riverwalk which preceded the business meeting. He asked Joan Giordano to call the roll; she did, and determined that a quorum was present for official conduct of business. (See Attachment A)

Through motion made by Carlisle Harrell, and second by Cheryl Byrd, the minutes from the previous meeting were approved as mailed, with two modifications: Yates Barber asked that under **OLD BUSINESS**, the information concerning the Currituck Sound Study funds be corrected to say that the funds were still available. And Chairman Haste asked that the word "resent" (contained in the same paragraph) be changed to "re-sent" because he felt it read as though he was resenting having to send letters to the NC Congressional delegation. Chairman Haste continued on to say he had received acknowledgement of the letters from Senators Helms and Edwards indicating they would do all they could to see the funds were allocated to the Study project.

Chairman Haste then offered congratulations to Cheryl Byrd for the respectable showing she received during the recent NC House of Representatives election. As a result of running for the State House, Cheryl no longer retains her seat as a Dare County commissioner. Because she was that group's appointed delegate to the Pasquotank River Basin Regional Council (PRBRC), question arose about her remaining on the PRBRC. Chairman Haste urged her to remain, and asked Joan Giordano to contact the Dare Co. offices to request her continued involvement on their behalf.

Due to the absence of some county officials, Chairman Haste requested that those members be contacted to determine their preference for remaining on the PRBRC. It was brought to Chairman Haste's attention that the members in question were in violation of the PRBRC by-laws which state that more than <u>2 UNEXCUSED</u> absences resulted in expulsion from the group. Despite this policy, he wanted them to be contacted and also wished that the <u>entire PRBRC</u> membership be consulted about meeting in the evening, as opposed to the late afternoon. He thought that perhaps the present meeting hour was inconvenient, and resulted in non-attendance.

Rodney Johnson, Albemarle RC&D Council Chairman, presented an update on the PRBRC demo project (Winfall constructed wetland system for filtering backwash from the town's water treatment plant), and indicated, through the use of slides and comment,

that the project is progressing well. Of special note, was the use of inmate labor for site preparation and cleaning up.

Noah Hill, Virginia Dept. of Conservation and Recreation, explained the formation of the Va. Watershed Roundtables that are (somewhat) patterned after the APNEP Regional Councils. Mr. Hill is the Watershed Field Coordinator for the Va. DCR and performs necessary liaison activities between the two states with respect to cooperation and coordination of CCMP implementation. He also commented on the status of the pending MOA between North Carolina and the Commonwealth of Virginia, saying it was nearing final approval in its travels through Richmond.

Bob Glennon, USF&W planner, gave a presentation pertaining to area Wildlife Refuges. Mr. Glennon is tasked with developing Comprehensive Conservation and Management Plans for the wildlife refuges in NC and Virginia. He noted that there are 11 refuges in the Tar-Pam, Roanoke, Neuse and Cape Fear ecosystems, each with a specific focus. For example, the Alligator River Refuge is focused on the reintroduction of the red wolf. Chairman Haste asked that he keep the PRBRC updated from time to time on progress of CCMP development.

Under the **NEW BUSINESS** portion of the agenda, Kate Moore, DWQ Planner and staff person responsible for developing the Chowan and Pasquotank Basinwide Water Quality Management Plans, distributed a handout updating water quality information in the Pasquotank river basin. (See Attachment B) Ms. Moore was asked by a RC member to please gather water quality information pertaining specifically for the New River, as he understood there was a spill there which may have compromised water quality.

Under the **PUBLIC COMMENT** portion of the agenda it was noted that FEMA was intending to update the flood maps for 6 NC river basins including the Cape Fear and the White Oak.

Cheryl Byrd asked that a summary of the Coordinating Council meeting originally scheduled for January 15th, be made at the next meeting. She further requested exercising caution when scheduling meetings because most Boards of County Commissions meet the 1st and 3rd Mondays of the month.

There being no further business, the meeting was adjourned. The next meeting date was set for February 15th in Columbia at the Municipal Building, beginning at 4:00pm.