## Decision Support Activities for the Albemarle-Pamlico Region

Dean E. Carpenter Albemarle-Pamlico National Estuary Program

3 February 2010

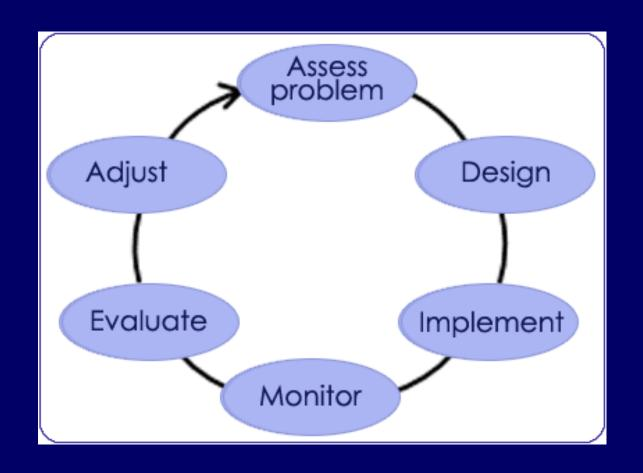


### Environmental Intelligence

"...good decisions depend on the ability to create 'environmental intelligence' that can be accessed by decision makers. The strongest intersection between human decision making and environmental stresses is at a regional or local level. Its five critical elements are integrated regional observations, a comprehensive and accessible regional data and information system, process studies designed to improve regional prediction, a regional climate modeling capability appropriate for society's needs, and efforts to promote the intersection between research, operations, and applications The uniqueness of this framework stems from the level of integration, scale of prediction, and promotion of new modes of research."



### APNEP CCMP 1.0: Adaptive Management





### APNEP Targets 2008-2009

- Comprehensive Conservation & Management Plan (CCMP) 2.0
- Indicator Specification 1.1
- Integrated Monitoring Strategy 1.0
- Ecosystem Assessment 1.0
- Ecosystem-Based Management Plan 1.0

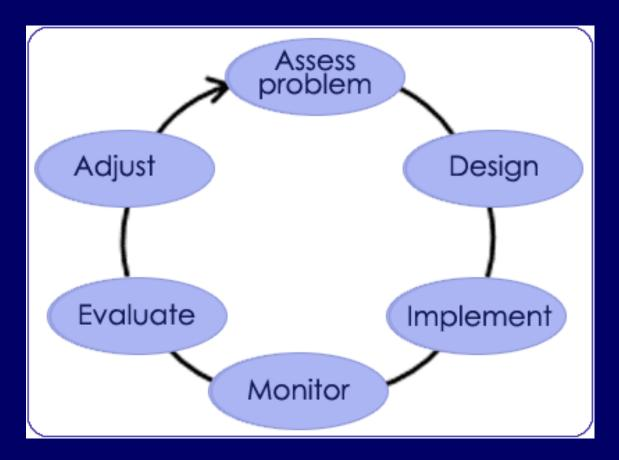




- CCMP Steering Committee
- Kickoff Meeting: Objectives by Theme
- Objectives Brainstorm Meeting
- Objectives Classification by Staff
- NEP Requirement: December 2010



### APNEP CCMP 2.0: Ecosystem-Based Management






### **Indicator Specification 1.1**

- Science & Technical Advisory Committee Initiation
- Indicator Definition
- Indicator Criteria
- Conceptual Model
- National Estuary Program Guidance
- Indicator Steering Committee Evaluation
- APNEP Adoption
- Resource Monitoring & Assessment Teams Refinement
- Indicator Steering Committee Evaluation
- Management Conference Evaluation
- Public Feedback



### Regional Ecosystem Model





# Living Aquatic Resource Indicators

Module	Category	Dimension		Indicator
outilo	Jarogory	:	VI-A-1-a	
VI: Living Aquatic Resources		VI-A-1: Community Simplification	VI-A-1-b	Low-Diversity Benthic Macroinvertebrate Faunas
	VI-A: Incidents of Concern	VI-A-2: Acute Events	VI-A-1-0 VI-A-2-a	Fish Kills
	. A moderna or concern	VI-A-3: Figh and Challfigh	VI-A-3-a	Acute Fish Disease Incidence
		VI-A-3: Fish and Shellfish Diseases/Parasites	VI-A-3-b	Chronic Fish Disease/Parasite Incidence
	VI-B: Aquatic Habitat		VI-A-3-c	Incidence of Dermo (Perkinsus marinus) in Oysters
		VI-B-1: General Habitat Condition	VI-B-1-a VI-B-1-b	Rare Taxa Presence Rare Community Representation
			VI-B-1-c	
			VI-B-1-d	SAV Area/Zone/Density/Potential/Phenology by Species
		VI-B-2: Anadromous Fish Habitat	VI-B-2-a	Quality & Extent of Anadromous Fish Spawning/Nursery Areas
			VI-B-2-b	Inaccessible Fish Spawing Area by Obstruction Type
		VI-B-3: Aquatic Protected Areas		:
		VI-C-1: Marine Mammals	VI-B-3-a	Oyster Sanctuaries & Shellfish Harvest Closure Areas
	VI-C: Living Resource Populations	VI-O-1. Marine manimas	VI-C-1-a	Bottlenose Dolphin Range and Population Condition
		VI-C-2: Fish	VI C C =	Fish Stock Condition (SSB and Age Structure) by Commercial and
			VI-C-2-a	Recreational Species
			VI-C-2-b	Fish Population Condition by Ecologically Important Species
			VI-C-2-c	Atlantic Sturgeon and Carolina Madtom Occurrences
			VI-C-3-a	Diamondback Terrapin Range and Population Condition
		VI-C-3: Reptiles	VI-C-3-b	Freshwater Turtles Range and Population Condition
				1
			VI-C-3-c	
			VI-C-3-d	Sea Turtles Range and Population Condition  Blue Crab Spawning Stock Biomass
		VI-C-4: Crustaceans		Penaeid Shrimp Stock Condition
			VI-C-4-c	Spiny Crayfish Occurrence
		VI-C-5: Rivalve Molluses	VI-C-5-a VI-C-5-b	
		VI-G-5: Bivaive Molluscs		
		VI-C-6: Freshwater Invertebrates	VI-C-5-c VI-C-6-a	Freshwater Mussels Range and Population Condition  EPT Index
			VI-C-6-b	Invertebrate IBI Index
		VI-C-7: Microbes VI-C-8: Algae	VI-C-7-a VI-C-8-a	Zooplankton Community Structure  Algal Community Structure
	VI-D: Toxicant Burdens	VI-D-1: Toxicants in Tissue		
			VI-D-1-a VI-D-1-b	Total Toxicant Body Burdens in Species (TBD)  Mercury in Species (TBD) Tissues
			VI-D-1-c	Dioxin in Fish Tissue
			VI-D-1-d VI-D-1-e	Fish Consumption Advisories  Marine Mammal Tissue Contaminants
	IX-A: Invasive Species	IX-A-4: Amphibian Invasives	IX-A-4-a	TBD Species, Population, Status/Occurrences
		IX-A-5: Estuarine Fish Invasives	IX-A-5-a	TBD Species Population Status/Occurrences
		IX-A-6: Freshwater Fish Invasives	IX-A-6-a	TBD Species Population Status/Occurrences
		IX-A-7: Mollusc Invasives	IX-A-7-a	TBD Species Population Status/Occurrences
		IX-A-9: Crustacean Invasives	IX-A-9-a	TBD Species Population Status/Occurrences
		:		
		IX-A-10: Aquatic Insect Invasives	IX-A-10-a	
		IX-A-11: Aquatic Macrophyte Invasives	IX-A-11-a	Eurasian Watermillfoil Population Status/Occurrences
		IX-A-14: Aquatic Microbial Invasives	IX-A-14-a	TBD Species Population Status/Occurrences
IX: Species Introductions & Removals		IX-B-3: Vulnerable Reptiles	IX-B-3a	Diamondback Terrpain Range & Population Condition
		IX-B-4: Vulnerable Amphibians	IX-B-4-a	Neuse River Waterdog Range & Population Condition
			IV D.C.	
		IX-B-5: Vulnerable Estuarine Fish		
		IX-B-5: Vulnerable Estuarine Fish  IX-B-6: Vulnerable Freshwater Fish	IX-B-5-a	
			IX-B-6-a	Carolina Madtom Population Status
	IX-B: Vulnerable Species	IX-B-6: Vulnerable Freshwater Fish	IX-B-6-a IX-B-7-a	
	IX-B: Vulnerable Species	IX-B-6: Vulnerable Freshwater Fish	IX-B-6-a IX-B-7-a IX-B-7-b IX-B-7-c	Carolina Mactom Population Status Triangle Floater Occurrences Roanoke Slabshell Occurrences Tar Spiny Mussel Occurrences
	IX-B: Vulnerable Species	IX-B-6: Vulnerable Freshwater Fish  IX-B-7: Vulnerable Molluscs	IX-B-6-a IX-B-7-a IX-B-7-b IX-B-7-c	Carolina Mediom Population Status Triangle Floater Occurrences Reanoke Stabshell Occurrences
	IX-B: Vulnerable Species	IX-B-6: Vulnerable Freshwater Fish  IX-B-7: Vulnerable Molluscs  IX-B-9: Vulnerable Crustaceans	IX-B-6-a IX-B-7-a IX-B-7-b IX-B-7-c	Carolina Mactrom Population Status Triangle Floater Occurrences Roanoke Slabshell Occurrences. Ter Spiry Mussel Occurrences Owarf Wedge Mussel Occurrences
	IX-B: Vulnerable Species	IX-B-6: Vulnerable Freshwater Fish  IX-B-7: Vulnerable Molluscs	IX-B-6-a IX-B-7-a IX-B-7-b IX-B-7-c IX-B-7-d	Carolina Mactrom Population Status Triangle Floater Oppurrences Reanoke Slabshell Occurrences Tar Spriny Mussell Occurrences Owart Wedge Mussel Occurrences North Carolina Spiny Craylish Occurrences



### Integrated Monitoring Strategy 1.0: Continuum

- Independence: Knowledge of partners monitoring strategies
- Cooperation: Taking advantage of common geography, timing
- Collaboration: Opportunities to leverage partners' monitoring networks
- Integration: Working toward a common set of regional ecosystem objectives



## Ecosystem-Based Management Plan 1.0

- Staff Interest
- National Estuary Program Interest
- Policy Board Briefing
- STAC Meeting Theme
- Implementation Paper
- EBM Working Group
- Proposal to Policy Board



#### **Essential Elements of EBM**

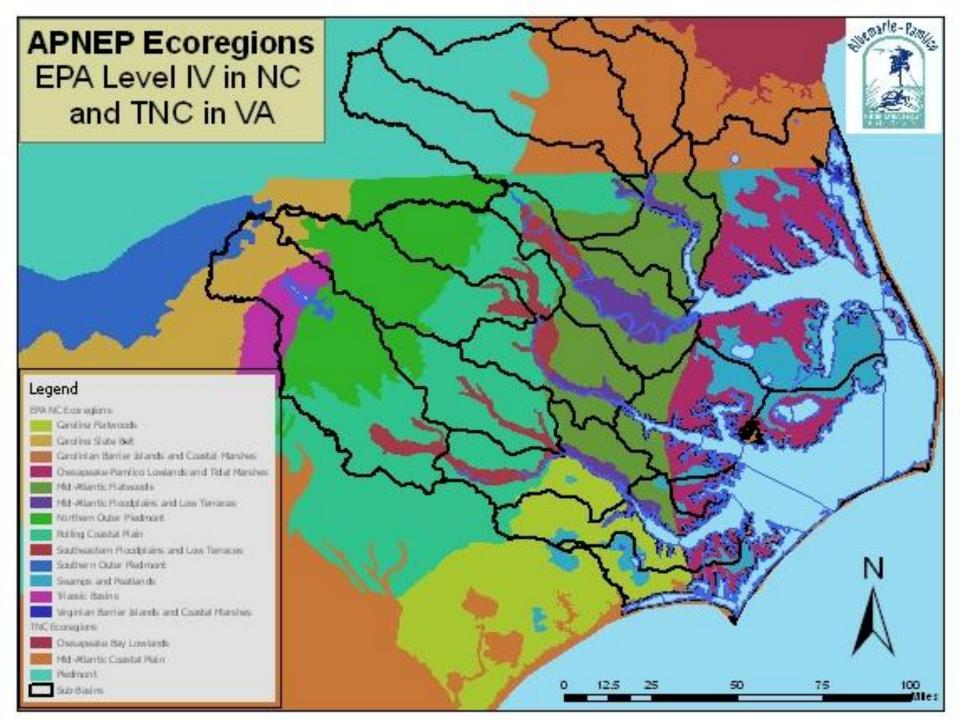
- A holistic vision and plan that includes a comprehensive description of the A-P system and articulation of multiple management objectives.
- A community that has effective engagement of policy makers, managers, scientists, & stakeholders.
- A process that includes effective adaptive management to address a changing system.
- A framework that includes appropriate authority, implementation area, management institutions, financial resources, and effective communications.



### STAC Action Plan: Ecosystem Assessment 1.0

- Contributors: APNEP federal, state, local partners (lead = Resource M & A Teams)
- Content: Timely technical information within a decision support system to help answer seven policy-based questions involving ecosystem services: magnitude, extent, trend, cause, source, risk, and solutions
- Target Dates: 2010 (condition), 2011 (diagnosis), and 2012 (forecasts)





### Heinz Center's State of the Ecosystem Assessment Format

- Summation Table: What do the most recent data show? Have data values changed over time?
- Part 1: Why is the indicator important?
- Part 2: What does this indicator report?
- Part 3: What do the data show?
- Part 4: Understanding the data (or discussion)
- Part 5: Why can't the entire indicator be reported at this time?
- Technical note (appendix)

